# 4.4 Defining Political Boundaries

# Objective and Essential Learning

- 4.4 Define types of political boundaries used by geographers.
  - Types of political boundaries include relic, superimposed, subsequent, antecedent, geometric, and consequent boundaries.



### Antecedent

- Borders that are established before there has been major settlement by people in a territory.
- Examples:
  - 49th parallel that separates the United States and Canada



### Subsequent

- Borders that are drawn in areas that have been settled by people, typically due to changes that have occured over time.
- Example:
  - Boundaries in Europe have changed frequently throughout history usually in response to a new empire, war, or political agreement.



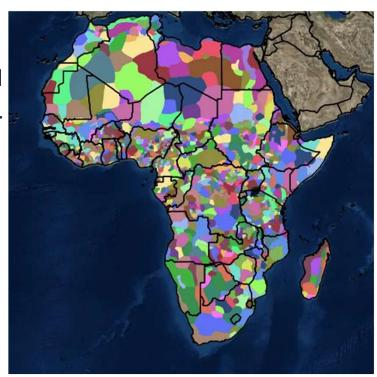
### Consequent

- Type of subsequent boundary takes into account the existing cultural distribution of the people living in the territory and redevelops boundary lines to more closely align with cultural boundaries.
- Example:
  - The boundary between Nunavut and the rest of Canada - drawn in 1999, established a province that coincided with indigenous groups



### Superimposed

- Border that is drawn over existing and accepted borders by an outside force.
- Example:
  - The Berlin Conference imposed arbitrary boundaries throughout the continent of Africa.

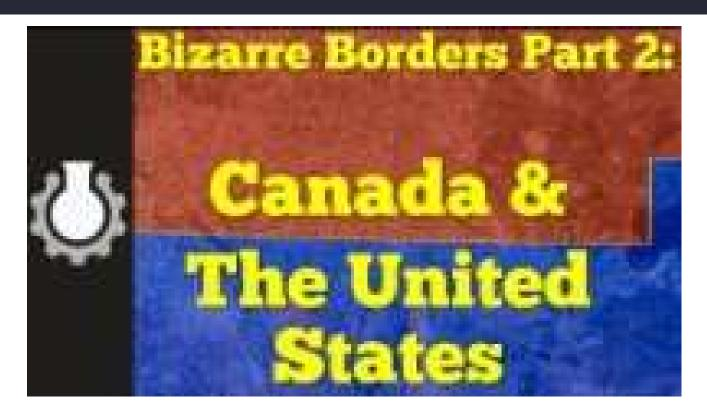


### Geometric

- Borders that are established on straight lines of latitude and longitude instead of physical or cultural boundaries.
- Examples:
  - The Sykes-Picot agreement, Europeans split up the Arab provinces of the Ottoman Empire after World War I.
  - Established border between Saudi Arabia and Iraq
  - Also a superimposed boundary.

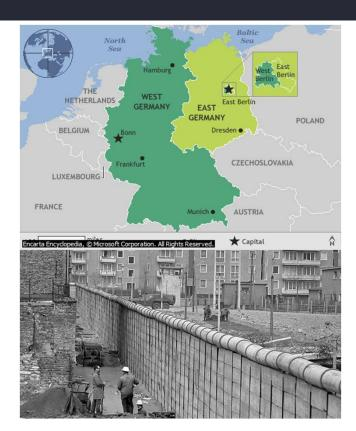


# https://youtu.be/qMkYllA7mgw



### Relic

- Border that no longer exists, but has left some imprint on the local cultural or environmental geography.
- Examples:
  - Boundary between East Germany and West Germany during the Cold War
  - The Iron Curtain
  - The Confederacy in the US



# Types of Boundaries Story Map

Link to Story Map: <a href="http://arcg.is/18TmrT">http://arcg.is/18TmrT</a>

 Answer the following questions as you navigate the Story Map