-
-
-







Objectives and Essential Learning

1.7 Describe different ways that geographers define regions.

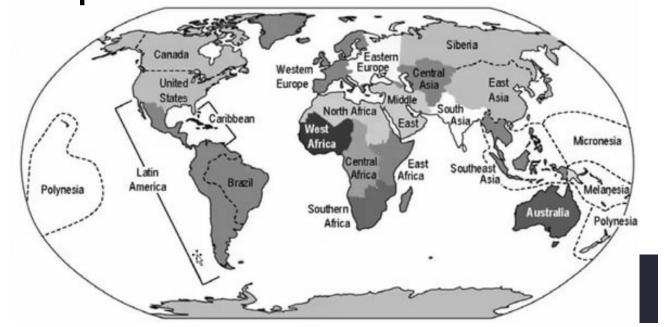
- 1.7.1 Regions are defined on the basis of one or more unifying characteristics or on patterns of activity.
- 1.7.2 Types of regions include formal, functional, and perceptual/vernacular.
- 1.7.3 Regional boundaries are transitional and often contested and overlapping.
- 1.7.4 Geographers apply regional analysis at local, national, and global scales.



What is a regions?

Regions: A geographic area with common characteristics and patterns

- 1. Formal
- 2. Functional
- 3. Perceptual/ Vernacular



FORMAL REGION

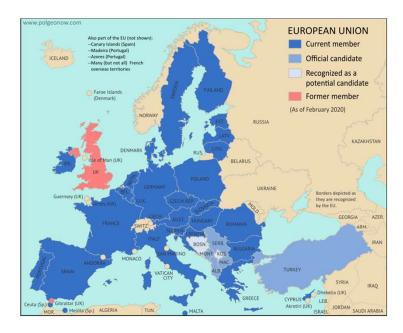
Definition: A geographic area with common attributes, traditionally defined by economic, social, political, or environmental characterizes.





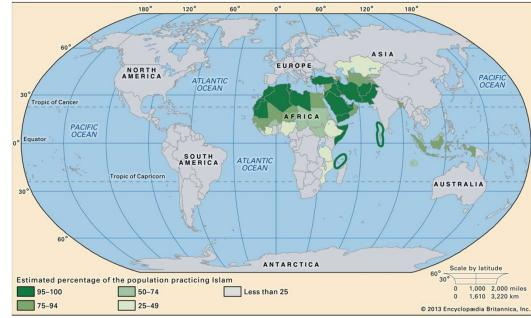
EXAMPLE: Economic Region

European Union (EU) Free Trade. Common currency (the Euro).



EXAMPLE: Social/Cultural Region

Islamic World: <u>Distribution</u> of Muslim followers is primarily <u>clustered</u> in SW and C Asia and N Africa.



EXAMPLE: Political Region

Europe. The states & capitals in Europe.



EXAMPLE: Environmental

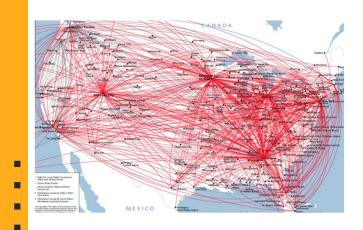
The Sahara Desert: Desert region which separates N Africa and Sub-Saharan Africa.



FUNCTIONAL REGION

Definition: organized around a central node (focal point) and the relationship is typically based around economics, travel

or communication.

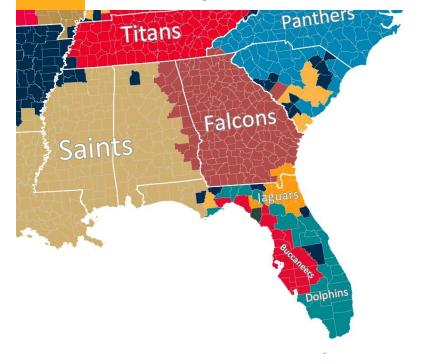


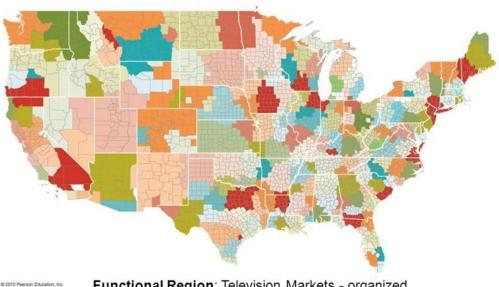




EXAMPLE: A functional region

Delivery zones, NFL teams, newspaper service





Functional Region: Television Markets - organized around a node of focal point – broadcast signal (note the outlines of the states and counties are formal regions)

PERCEPTUAL REGION

A geographic area that has no perfect definition, it only exists because of people's beliefs, feelings, and attitudes towards a region

Sense of place & cultural identity.



1

EXAMPLE: Perceptual Region

The South? Red neck, dumb, slow, etc.

